




















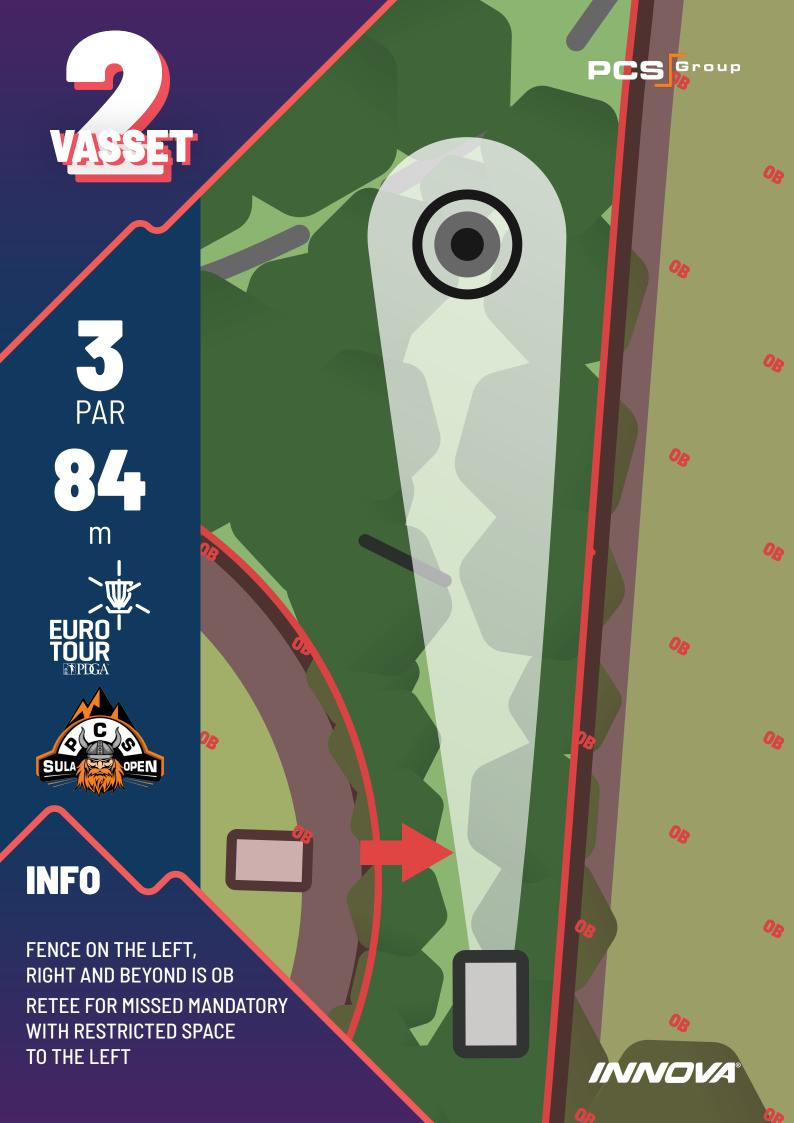



VASSET COURSE




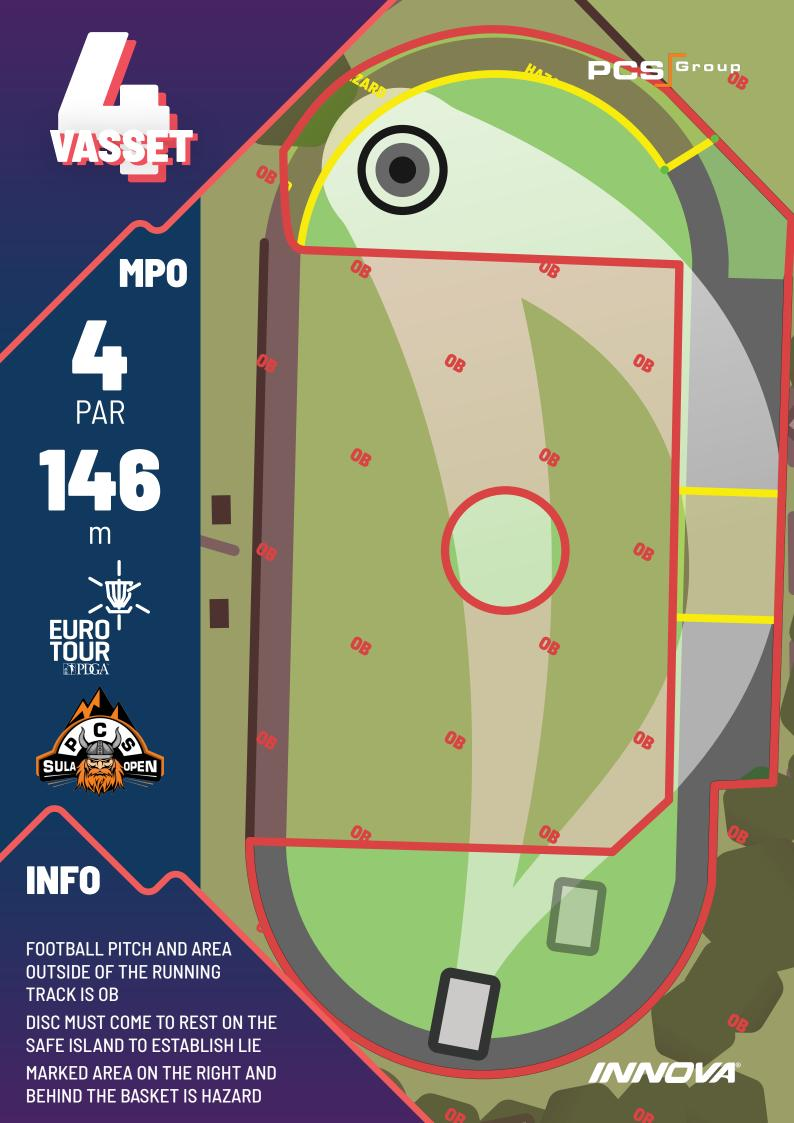
HOLE	1	2	3	4	5	6	7	8	9	10	11	12	13	14	15	16	17	18	TOT
PAR	3	3	3	4	4	3	4	3	4	4/5	5	3/4	3	4/5	3	3	3	3/4	62/66
MP0 (m)	132	84	126	146	170	122	166	80	156	211	300	124	70	202	79	88	84	159	2499
FP0 (m)	132	84	107	135	147	108	150	80	145	211	240	124	70	202	79	88	84	159	2345



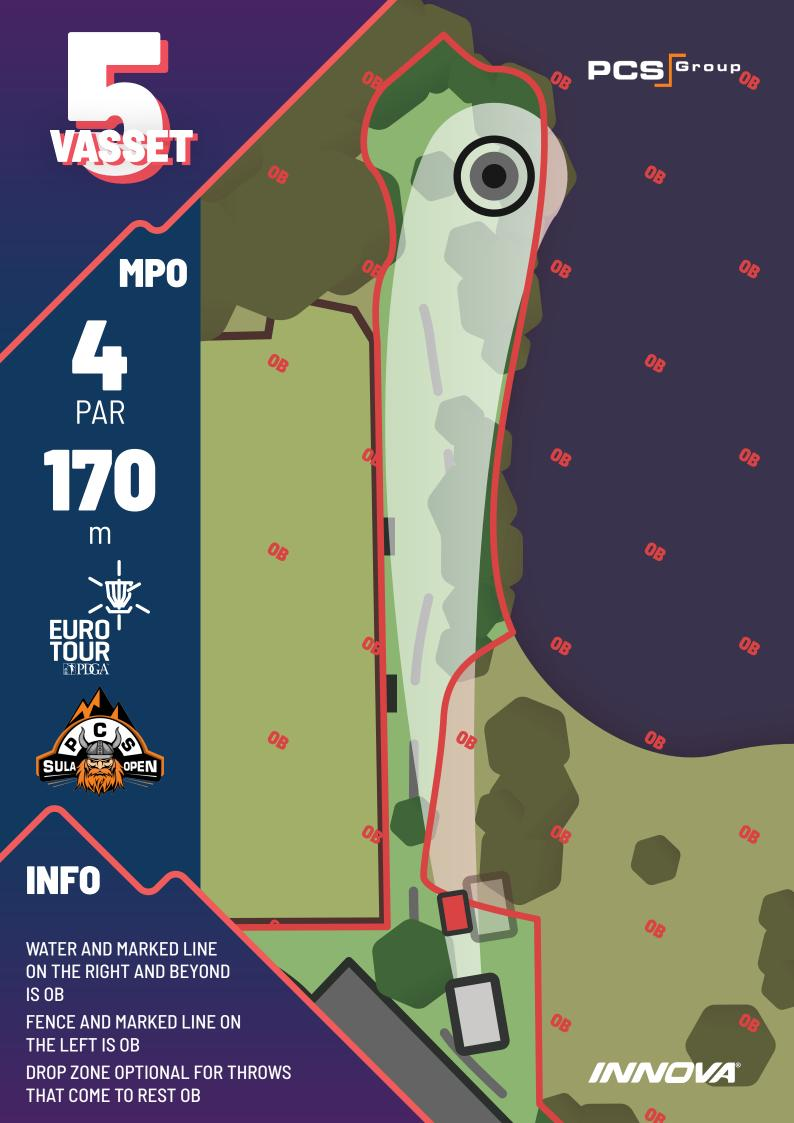





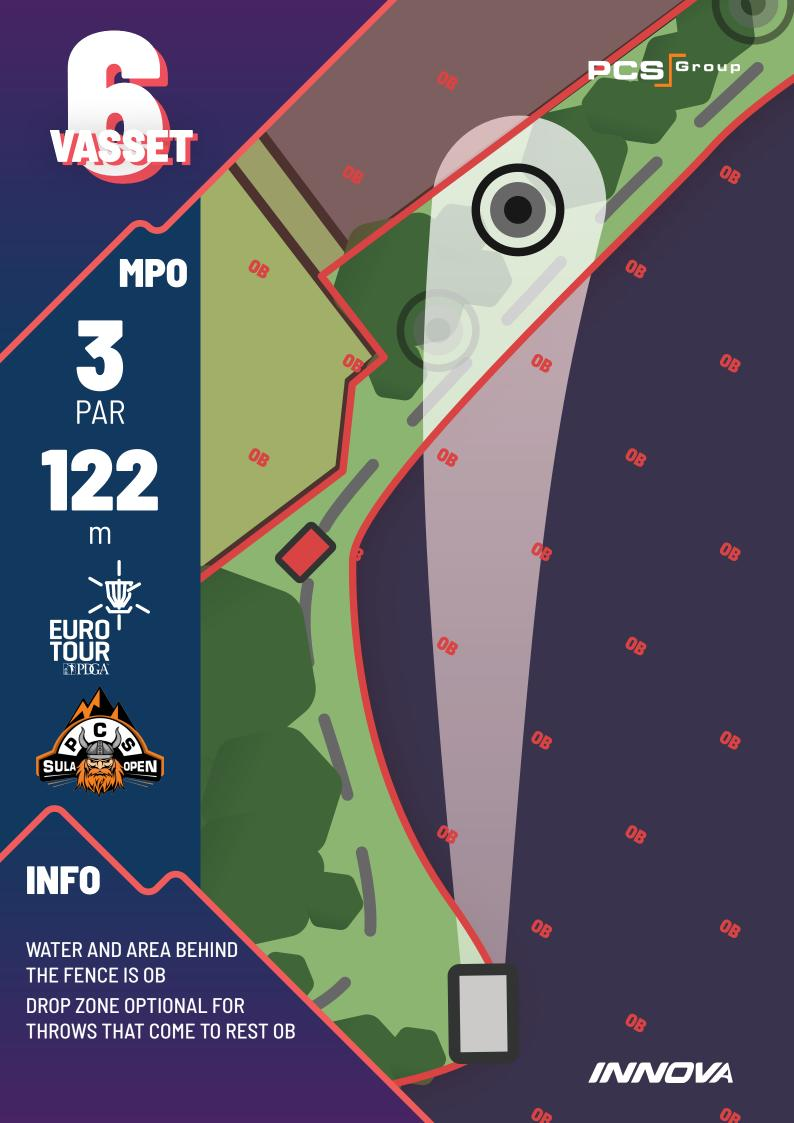


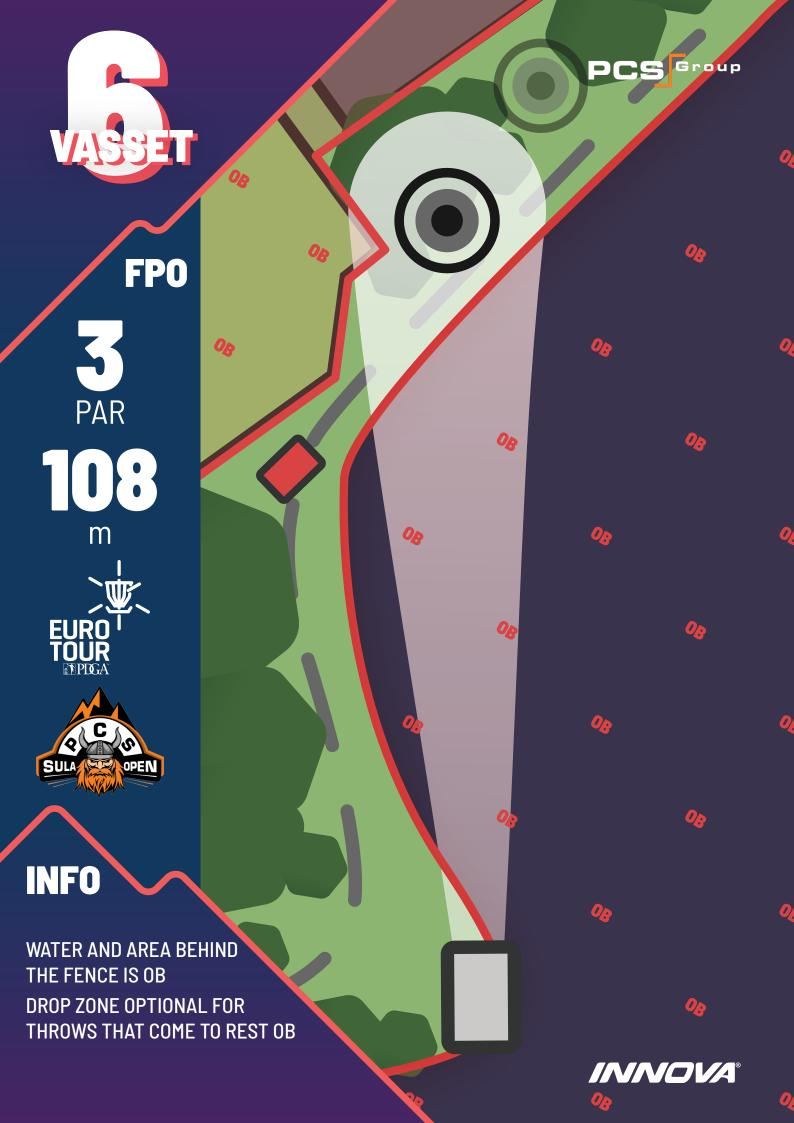


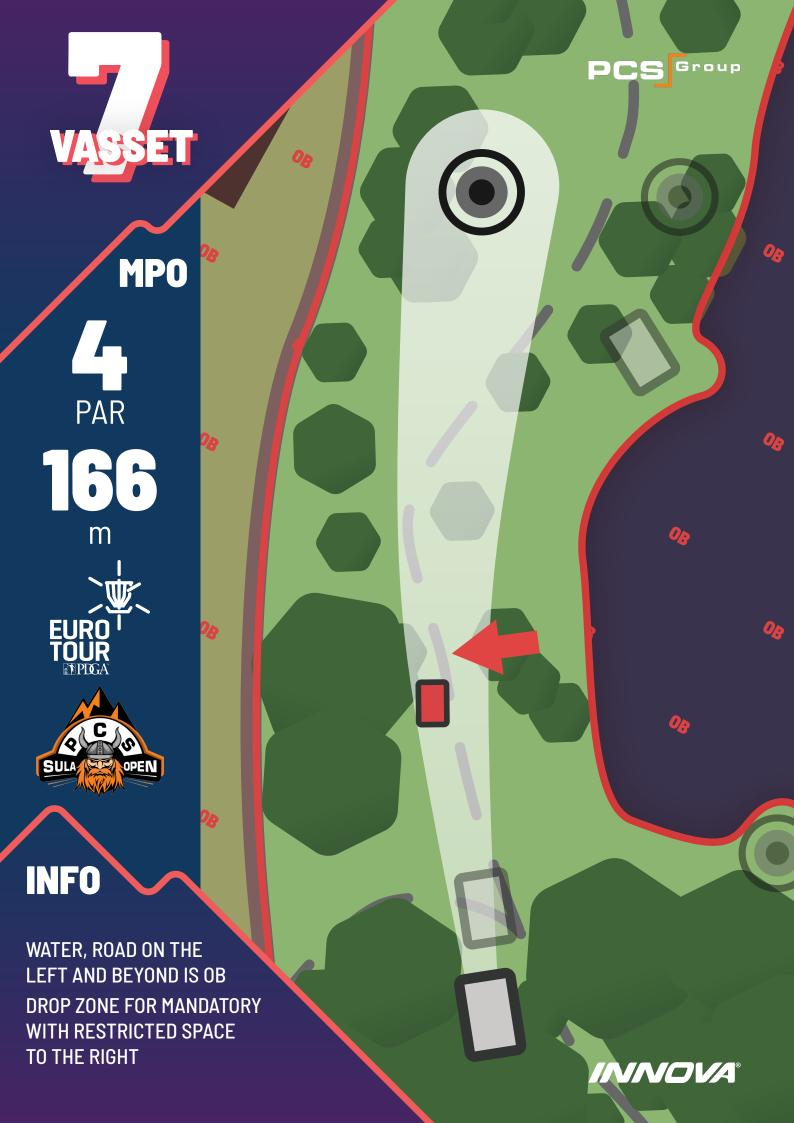


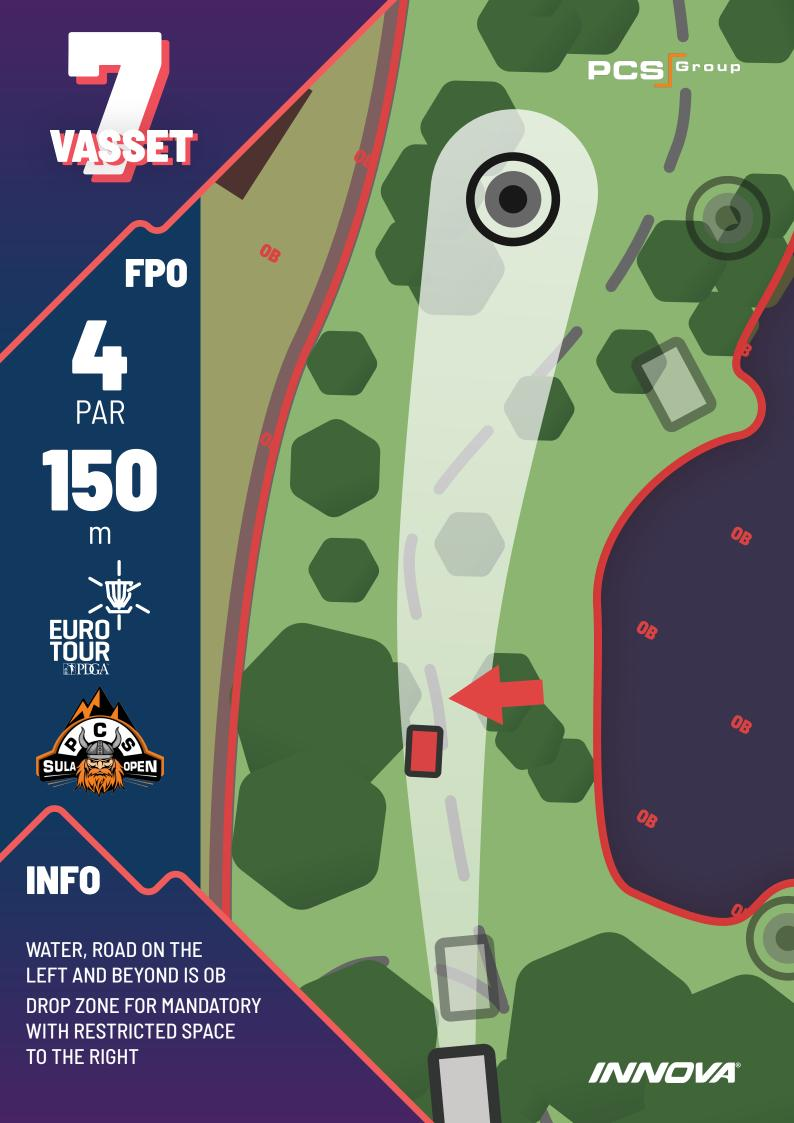
















PAR BO m

VASSET

INFO

WATER IS OB
RETEE FOR MISSED
MANDATORY WITH RESTRICTED
SPACE TO THE RIGHT

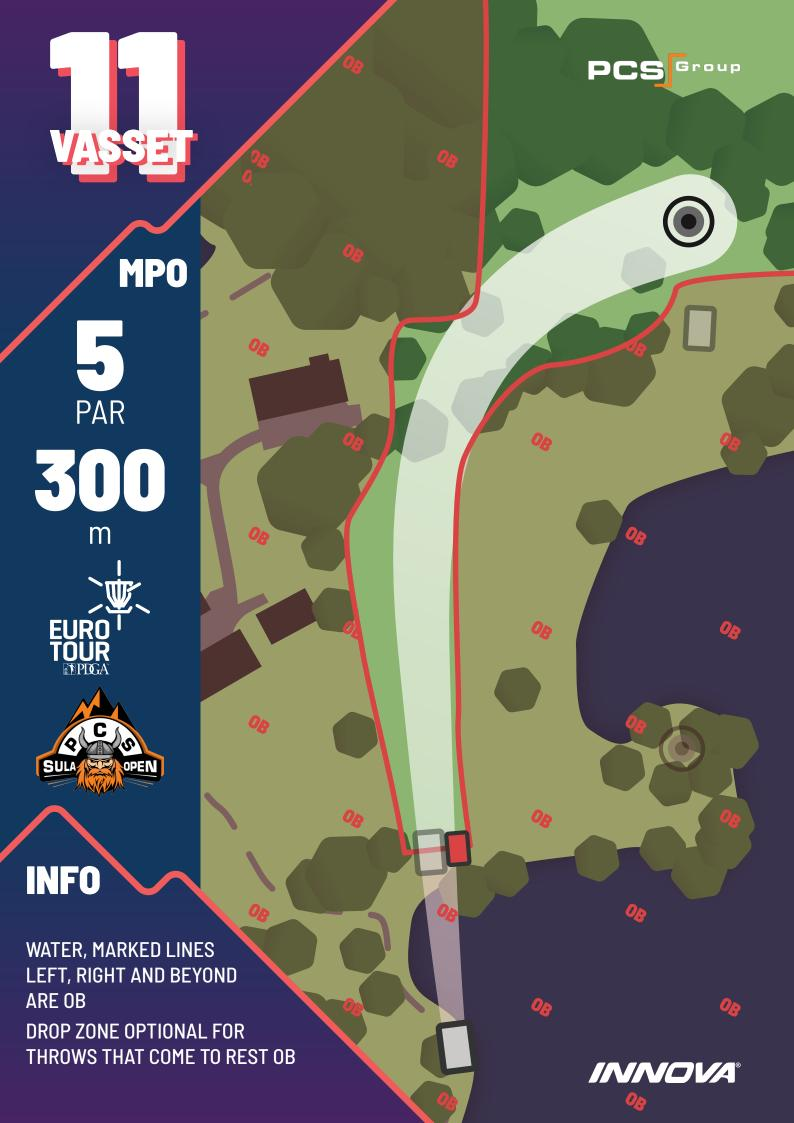


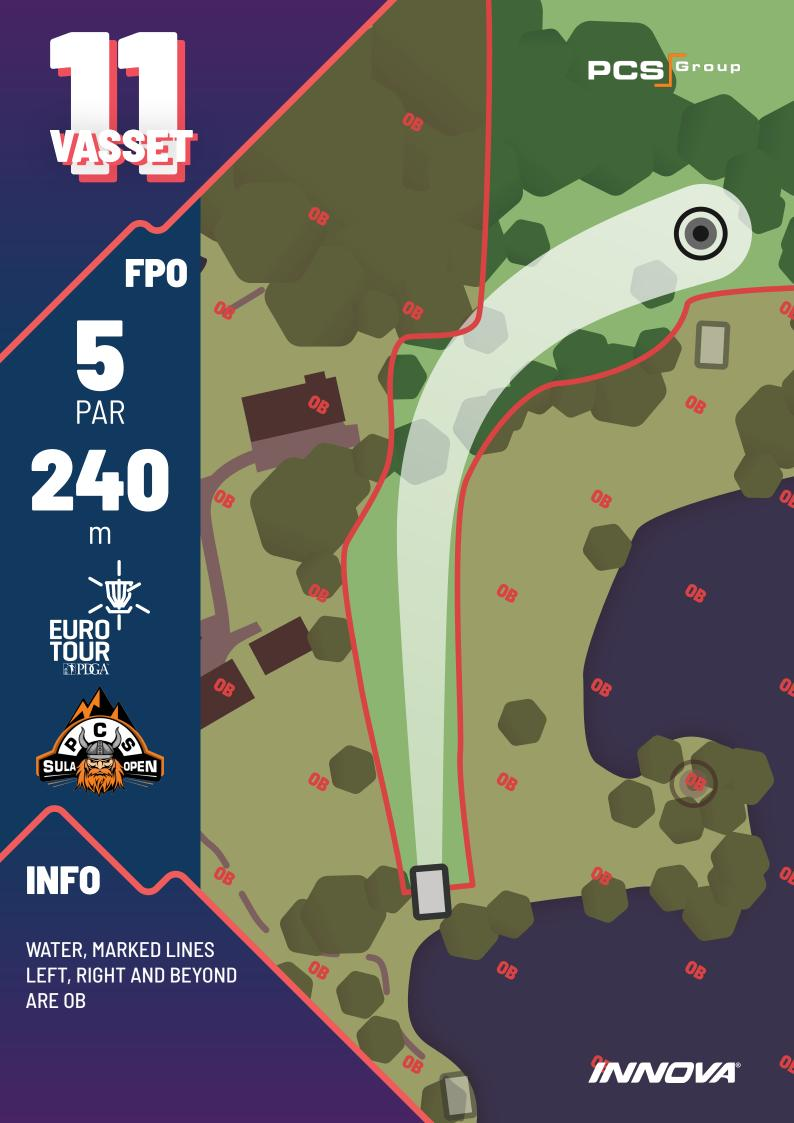










































OVERÅS COURSE

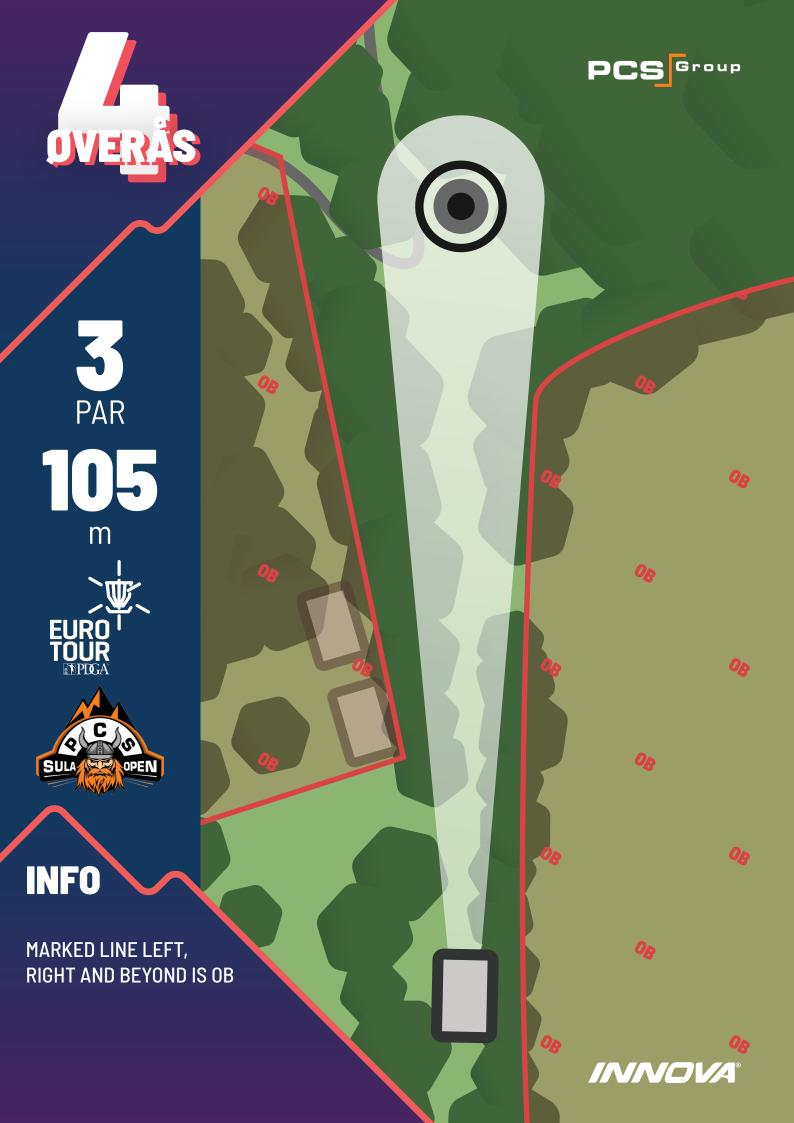



HOLE	1	2	3	4	5	6	7	8	9	10	11	12	13	14	15	16	17	18	TOT
PAR	3	3	3	3	3	3	4	4	3	3	3	3	4/5	3	4/5	4	4	4	61/63
MP0 (m)	124	108	111	105	99	94	205	160	104	100	88	111	222	125	290	185	155	194	2564
FP0 (m)	124	108	111	105	84	94	205	146	81	100	88	111	222	107	290	185	135	194	2474

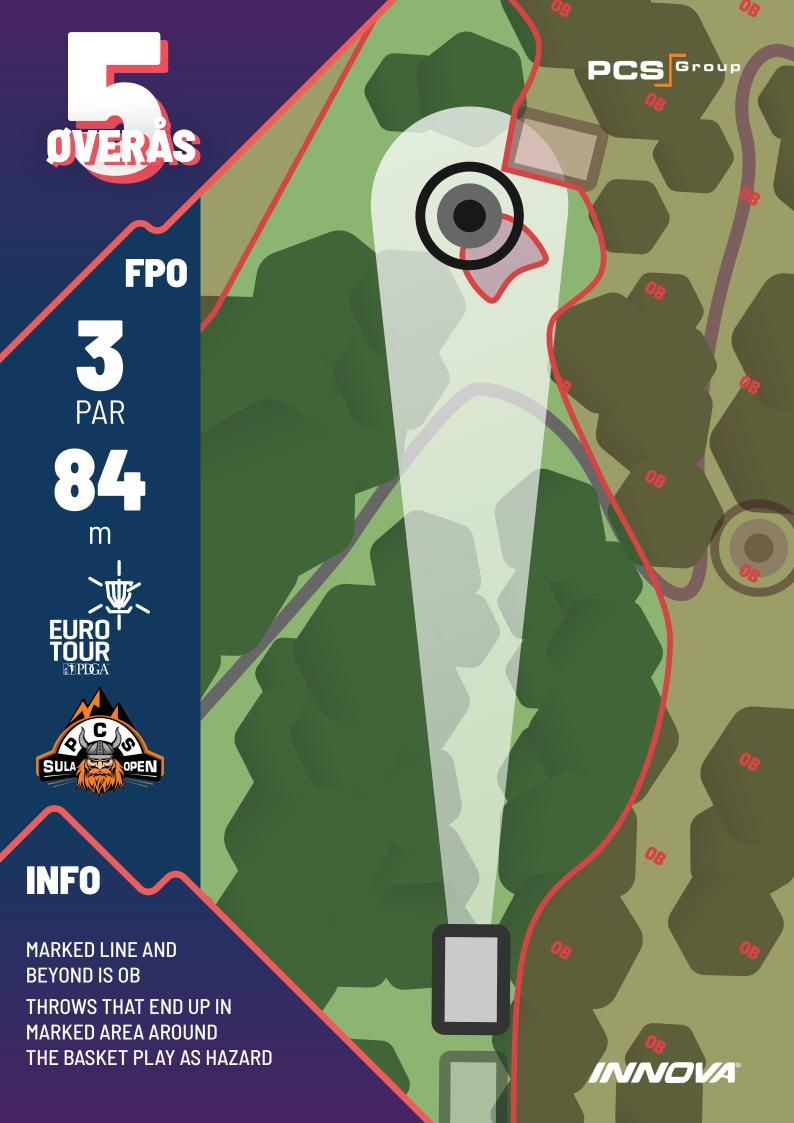
























PAR

104

m






INFO


ROAD ON THE LEFT AND BEYOND IS OB

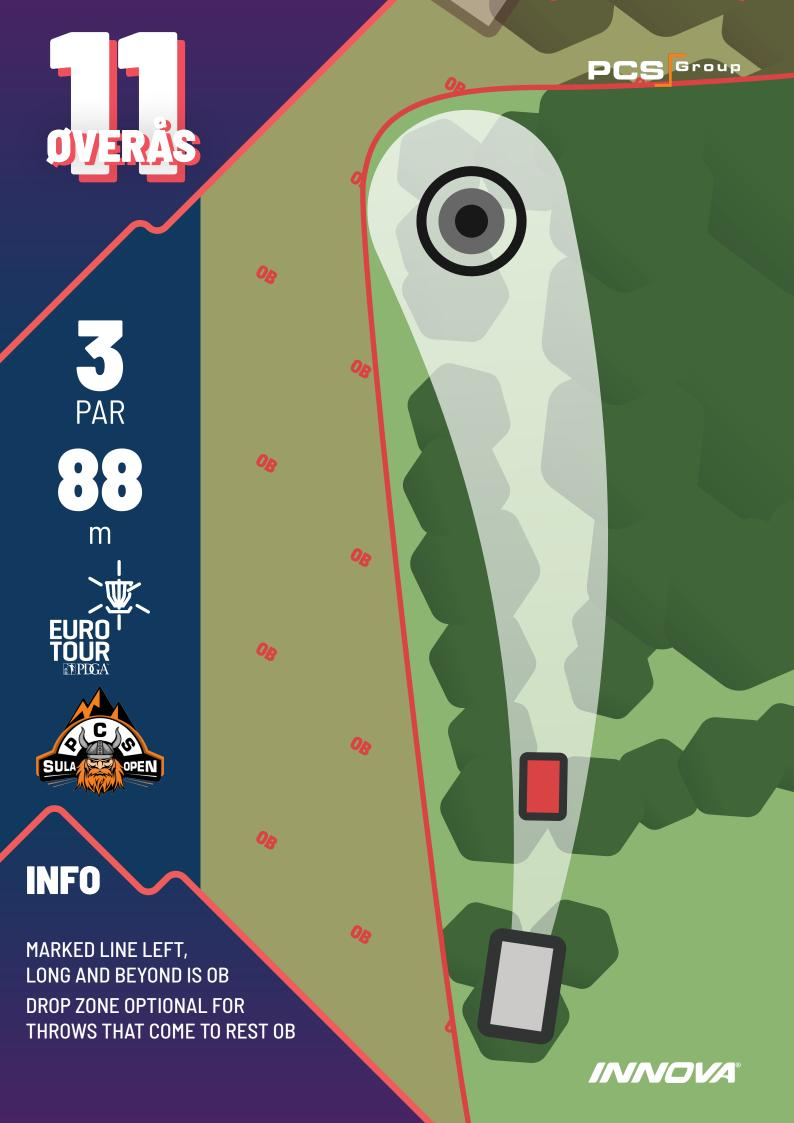
PCS Group




INNOVA











PCS Group

PAR

222 m





INFO

POND IN THE FAIRWAY, MARKED LINE LEFT, RIGHT, LONG AND BEYOND IS OB

